

ICS 2009

15TH INTERNATIONAL CONGRESS OF SPELEOLOGY

Proceedings, Volume 2

Symposia Part 2



Library of Congress Control Number 2009930608
ISBN 978-1-879961-34-0

PROCEEDINGS

15TH INTERNATIONAL CONGRESS OF SPELEOLOGY

VOLUME 2

SYMPOSIA, PART 2

Kerrville, Texas

United States of America

July 19–26, 2009

Produced by the organizing Committee of the
15th International Congress of Speleology

Published by the International Union of Speleology

© 2009 National Speleological Society, Inc.

Individual authors retain their copyrights as indicated in the text. All rights reserved. No part of this work may be reproduced or transmitted in any form or by any means, electronic or mechanical, including photocopying, recording, or any data storage or retrieval system without the express written permission of the copyright owner. All drawings and maps are used with permission of the artists.

Unauthorized use is strictly prohibited.

Printed in the United States of America.

- Mineral-lined thermal erosion channels in a hollow tumulus complex, Kilauea Caldera, Hawaii, USA. William R Halliday. 657
- Unusual rheogenic caves of the 1919 "Postal Rift" lava flow, Kilauea Caldera, Hawaii. William R. Halliday. 662
- Principles of pyroduct (lava tunnel) formation. Stephan Kempe. 668
- Interpreting the genesis of Thurston Lava Cave, Kilauea, Hawai`i. Stephan Kempe, Horst-Volker Henschel. 675
- Archaeology and ¹⁴C dates of the Kamakalepo/Waipouli/Stonehenge area, Nahalehu, Hawai`i. Stephan Kempe, Horst-Volker Henschel, Harry Schick, Basil Hansen. 682
- Jordanian lava caves and their importance to understand lava plateaus. Stephan Kempe, Ahmad Al-Malabeh, Horst-Volker Henschel. 690
- Possible lava tube development in the San Luis Valley and southeastern San Juan Mountains, Colorado. Douglas Medville. 698
- Seventeen years beneath Hualalai: A summary of caving experience. Douglas and Hazel Medville, Peter and Ann Bosted, Don Coons, Dave Bunnell, Nevin and Judy Davis, Bob Richards, John Rosenfeld, Steve Smith, Bernard and Sandy Szukalski. 703
- Composition of bacterial mats in El Malpais National Monument, New Mexico, USA: Comparison and contrasts with bacterial communities in Hawai`i lava tubes. Monica Moya, Matthew G. Garcia, Michael N. Spilde, Diana E. Northup. 709
- Umm Jirsan: Arabia's longest lava-tube system. John J. Pint. 714
- Identification of the microbial communities associated with roots in lava tubes in New Mexico and Hawaii. Jessica R. Snider, Monica Moya, Matthew G. Garcia, Michael N. Spilde, Diana E. Northup. 718
- As-Suwayda lava caves (southern Syria): speleological study combining geology and history. Johnny W. Tawk, Fadi H. Nader, Sami Karkabi, Waleed Jad. 724

Symposium 10. Protection and Management of Rare and Endangered Subterranean Fauna 731

- Gating a cave protects a bat colony...eventually. Debbie C. Buecher, Andrea K. Goodbar. 733
- Regional habitat conservation planning in karst terrain, Williamson County, Texas, USA. S.W. Carothers, K. White, G.L. Galbraith, G.D. Boyd. 738
- Inciting public interest and professional partnerships in the inventorying and monitoring of cave invertebrates, Kartchner Caverns State Park. Robert Casavant, Steve Willsey, Steve Casper, Supapan Seraphin. 739
- The role of karst fauna areas in the advancement of karst conservation in central Texas. C. Clover Clamons, P.G. Pierre Paquin. 740
- Speleothems and living organisms: What kind of relationship? Paolo Forti. 741
- Conservation and management of the Brazilian free-tailed bat: Colony size and activity patterns using thermal imaging. Nikolay I. Hristov, Margrit Betke, Thomas H. Kunz. 748
- Biogeographical distribution of subterranean fauna in Apulia (Italy), in the context of the paleo-geographical evolution of the area. Salvatore Inguscio, Emanuela Rossi, Mario Parise. 749
- Detection probabilities of karst invertebrates in central Texas. Jean K. Krejca, Butch Weckerly. 755
- Bats: going...going...gone with the wind Thomas H. Kunz, Edward R. Arnett. 760
- Cave animals in show caves in Slovenia. Andrej Mihevc. 761
- On rarity and the vulnerability of subterranean fauna. Oana Teodora Moldovan. 762
- Cave microbial communities: Is protection necessary and possible? Diana E. Northup. 763
- Management of endangered karst invertebrates on the Balcones Canyonlands Preserve, Austin, Texas. Kathleen M. O'Connor, Mark Sanders, Paul Fushille. 768
- Conservation of species on the wrong track? Is conservation of species losing its way? Boris Sket, Franci Gabrovšek. 769
- Karst invertebrate habitat and the role of excavation. Peter Sprouse, Jean Krejca. 770
- Karst landscape evolution: Impacts on speciation, biogeography, and protection of rare and endangered species. George Veni. 771
- Preserve design for endangered karst invertebrates in Bexar County, Texas. Cynthia A. Watson. 777
- Phylogeographic modeling of the Edwards Aquifer karst as a management tool for rare and endangered species in central Texas: A case study using troglobitic *Cicurina* spiders. K. White, P. Paquin. 783

Symposium 11. Speleogenesis in Regional Geological Evolution and Its Role in Karst Hydrogeology and Geomorphology 785

- Origin and development of the Dam-Valley Lakes and related karst hydrogeologic systems: Amtkeli River (western Caucasus). G.N. Amelichev, B.A. Vakhrushev, V.N. Dublyanskiy. 787

- Base level rise and *per ascensum* model of speleogenesis (PAMS). Interpretation of deep phreatic karst, Vaclusion springs and chimney-shafts. Philippe Audra, Ludovic Mocochain, Jean-Yves Bigot. 788
- The pattern of hypogenic caves. Philippe Audra, Ludovic Mocochain, Jean-Yves Bigot, Jean-Claude Nobecourt. 795
- Morphology and genesis of caves in iron-rich rocks. Augusto Auler, Luís B. Piló. 801
- The alkali speleogenesis of Roraima Sur Cave, Venezuela. Hazel A. Barton, Paula Suarez, Brittany Muench, Juan Giarrizzo, Mark Broering, Eric Banks, Kathhuri Venkateswaran. 802
- Relations between speleogenesis and surface morphogenesis of an exhumed karst plain (the Slunj Karst Plain, Dinaric Karst, Croatia). Neven Bočić. 808
- How can ghost rocks help in karst development. Laurent Bruxelles, Yves Quinif, Michel Wiéin. 814
- Evolution of Portuguese karst regions in a basin-inversion setting: Importance of faulting and confinement on cave development and spring locations. José António Crispim. 819
- Age of caves in the Cordillera de la Sal (Atacama, Chile) Jo De Waele, Vincenzo Picotti, Paolo Forti, George Brook, Cucchi Franco, Zini Luca. 825
- Kraushöhle (Austria): Morphology and mineralogy of an alpine sulfuric acid cave. Jo De Waele, Lukas Plan, Philippe Audra, Antonio Rossi, Christoph Spötl, Victor Polyak, Bill McIntosh. 831
- The age of cave systems in central-east Sardinia: Preliminary data. Jo De Waele, Darryl Granger. 838
- Preliminary development of a quantitative karst classification system, PHORMS. Daniel H. Doctor, Benjamin F. Schwartz, Marcus O. Gary. 843
- Tectonic influences on speleogenesis in the Guadalupe Mountains, New Mexico and Texas, USA. Harvey R. DuChene, Kimberly I. Cunningham. 849
- Speleogenesis of the New England marble caves. Trevor Faulkner. 855
- The general model of cave development in the metalimestones of the Caledonide Terranes. Trevor Faulkner. 863
- Flow distribution at early stage of karstification and 3D geometry of cave systems. M. Filipponi, P.-Y. Jeannin. 871
- Morphology of Tjoarvekräjge – the longest cave of Scandinavia. Torstein Finnesand, Rane Curl. 878
- Correlation between passage levels in the Bellamar Cave System and marine terraces surrounding the Bay of Matanzas, Cuba. Esteban Grau González—Quevedo, Ivonne Vázquez de la Torre, Humberto Fernández Ramos. 884
- How karst works in Grand Canyon, Arizona, USA. Carol A. Hill, Victor J. Polyak. 885
- The possible speleogene-hypogene origin of the Warda Iron Ore Mine deposit (Jordan). Stephan Kempe, Ahmad Al-Malabeh, Horst-Volker Henschel. 891
- The deepest cave in the world in the Arabika Massif (western Caucasus) and its hydrogeological and paleogeographic significance. A.B. Klimchouk, G.V. Samokhin, Y.M. Kasian. 898
- Hypogenic speleogenesis in the Piedmont Crimea Range. A.B. Klimchouk, E.I. Tymokhina, G.N. Amelichev. 906
- Bathypheatic speleogenesis of some large karst springs in Croatia. Mladen Kuhta, Andrej Stroj, Željka Brkić, Alan Kovačić. 907
- First elements of the karstic evolution of a continental chalk catchment area of the Paris Basin, upper Avre River (Normandy, France). Laurent Magne, Joël Rodet. 908
- Speleogenesis of the hypogenic caves in central Italy. Marco Menichetti. 909
- Unique dissolutional morphologies in caves: A result of convective flow regimes. John E. Mylroie, Joan R. Mylroie. 916
- Karst Development in the Castile Formation of Eddy County, NM and Culberson County, TX: A study of multiple models for regional speleogenesis. Raymond Nance, Kevin Stafford. 923
- The speleogenesis of Kanaan Cave, Lebanon: Geomorphological interpretation and paleoenvironment records of Antelias Region. Carole K Nehme. 930
- The geomorphological mapping of Kanaan Cave, Lebanon: A new approach in the speleogenesis of a cave. Carole K. Nehme. 936
- Early Carboniferous unlithified cave sediments: Their implications. R.A.L. Osborne. 939
- Geologic history of the Black Hills Caves, South Dakota, USA. Arthur N. Palmer, Margaret V. Palmer, Victor Polyak, Yemane Asmerom. 946
- Geologic setting, structure, tectonic history and paleokarst as factors in speleogenesis in the Guadalupe Mountains, New Mexico and Texas, USA. J. Michael Queen. 952
- Pre-drainage development of the caves of the Guadalupe Mountains, New Mexico and Texas, USA. J. Michael Queen. 958

Symposium #11

SPELEOGENESIS IN REGIONAL GEOLOGICAL EVOLUTION AND ITS ROLE IN KARST HYDROGEOLOGY AND GEOMORPHOLOGY

Arranged by:
John Mylroie
Angel Ginés

BASE LEVEL RISE AND *PER ASCENSUM* MODEL OF SPELEOGENESIS (PAMS). INTERPRETATION OF DEEP PHREATIC KARSTS, VAUCLUSIAN SPRINGS AND CHIMNEY-SHAFTS.

PHILIPPE AUDRA¹, LUDOVIC MOCOCHAIN², and JEAN-YVES BIGOT³

¹*Polytech'Nice-Sophia, Engineering School of Nice - Sophia Antipolis University, 1645 route des Lucioles, 06410 BIOT, France*

²*University of Aix-Marseille, CEREGE, Europôle de l'Arbois, BP 80, 13545 Aix-en-Provence, Cedex 4, France & Centre de Sédimentologie - Paléontologie «Géologie des systèmes carbonatés», 13331 Marseille, Cedex 03, France*

³*French Association of Karstology*

In Mediterranean karsts, the Messinian Salinity Crisis induced first a deepening of the karst systems, then a flooding after the Pliocene transgression, and finally a reorganization of the drains after this base level rise. This reorganization mainly corresponds to the development of phreatic lifts: the chimney-shafts and the vauclusian springs. Such a *per ascensum* speleogenesis appears with a base level rise, which is caused by eustatism, by fluvial aggradation or valley infilling, or by continental subsidence. Consequently, we explain the origin of most of the deep phreatic cave systems (which are not hypogenic) by a base level rise which flooded the deep karst, producing phreatic lifts connected to vauclusian springs.

1. Introduction

Where no impervious aquiclude is present, cave levels can be correlated to base level (GRANGER et al. 2001; ANTHONY & GRANGER 2004; HÄUSELMANN et al. 2007). Authors generally explain them as the result of descending base level caused by valley incision. Cave levels are implicitly associated with a *per descensum* evolution. Since the ages of cave levels are correlated to successive stages of valley entrenchment, the lowest levels are considered the youngest, and conversely (PALMER 1987). And when a base-level rise is taken into account, its role is generally limited to the flooding and filling of cave systems, without noticeable speleogenesis.

Studies of speleogenesis associated with the Messinian-Pliocene eustatic cycle, i.e., the succession of Messinian Salinity Crisis (MSC) and Pliocene High Stand (PHS), demonstrate the speleogenetic role of base-level rise as a *per ascensum* process, by the formation of phreatic lifts, or "chimney-shafts" (MOCOCHAIN et al. 2006). By extension, other contexts of base level rise, mainly caused by fluvial aggradation, produce a similar speleogenesis, making it possible to extend the *Per Ascensum* Model of Speleogenesis (PAMS).

This paper presents our results, carried out first in the French Mediterranean area and associated with the impacts of the MSC. Second, we extrapolate to other contexts of base-level rise that also show a PAMS. Their origin could be eustatic, climatic (transgression or fluvial aggradation), or tectonic (regional subsidence).

2. The PAMS Associated with the Messino-Pliocene Cycle in the Mediterranean

The French Mediterranean periphery displays a cluster of deep phreatic cave systems (Fig. 1). Many authors once interpreted it by the Four State Model (FORD 1977), assigning a bathyphreatic origin with a speleogenesis not influenced by the base-level position. From the 1980s onward, according to concepts developed by Clauzon et al. (1997), the origin of such a deep-phreatic speleogenesis gradually shifted to the MSC. This revision provides conceptual tools based on the influence of large-scale base level changes on deep phreatic cave systems.

Recent studies have identified several types of flooded cave systems (MOCOCHAIN 2007; AUDRA 2007). This typology is built not only on morphological criteria, but also on the elevation of the caves according to the current base-level position. It is possible to distinguish flooded cave systems located mainly below the base level (marine or fluvial), from those currently in the vadose zone but having a phreatic origin.

2.1 Flooded coastal karst, the Port-Miou submarine spring

The Port-Miou submarine spring, near Marseille, is fed by part of the Provence karst (Fig. 1). It has been explored for more than 2 km and down to 179 m depth (Fig. 2). The offshore bathymetry reveals submerged karst features (dolines, poljes, and canyons) (BLANC & MONTEAU 1988; COLLINA-GIRARD 1996). The Cassidaigne Canyon is interpreted as an old pocket valley developed during the Messinian low

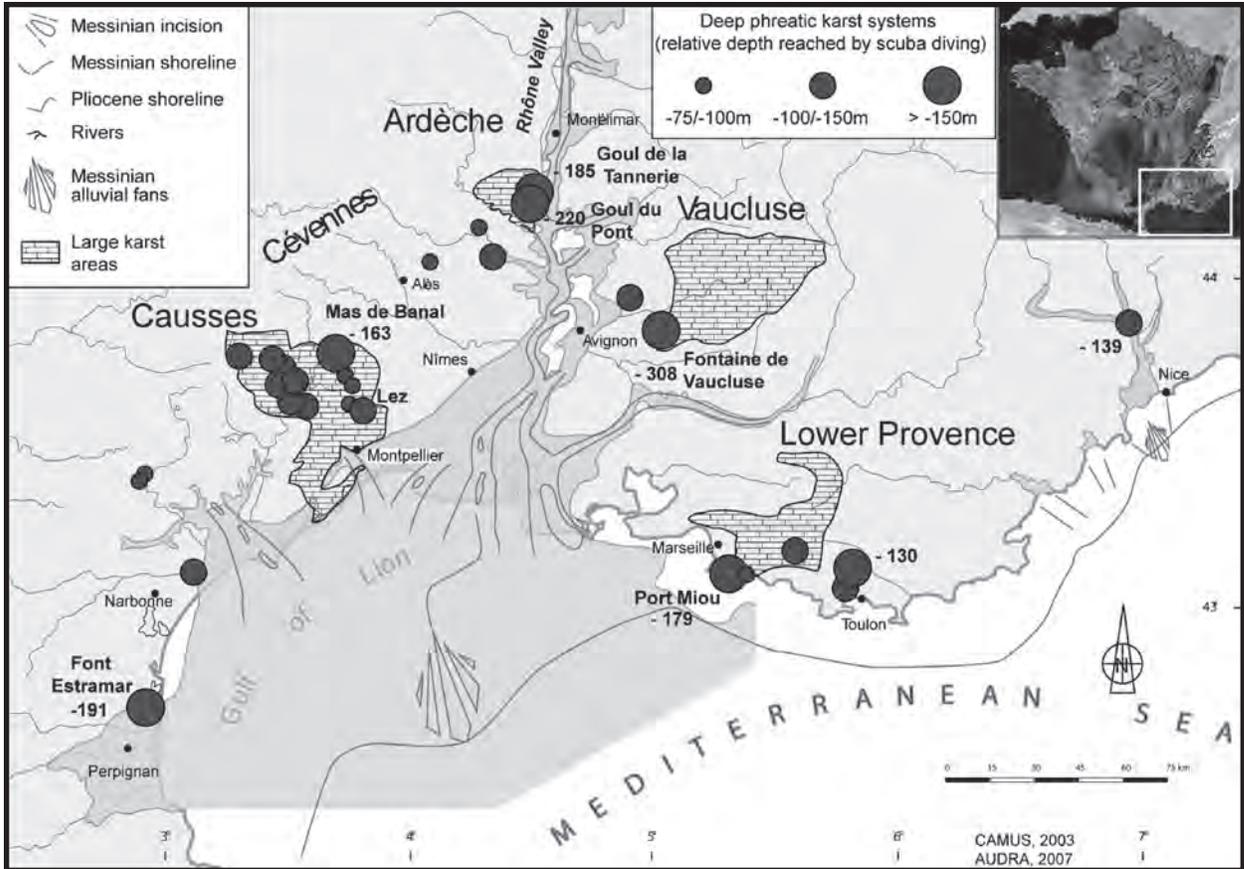


Figure 1: Deep-phreatic cave systems in Mediterranean France. All cave systems are connected to the Mediterranean or to the Pliocene rias (“flooded valley”) (map after Clauzon et al. 1997; Camus 2003; caves updated from Audra 1997).

sea level. Since the Pliocene transgression, the deep karst has been flooded. Sea water enters several kilometers into the aquifers through the old Messinian drains. This intrusion is responsible for the salinity of the spring (GILLI 2001; BLAVOUX et al. 2004; CAVALERA 2007).

2.2 Flooded continental karst: the Fontaine de Vaucluse

The Fontaine de Vaucluse drains the largest karst area of France (1130 km², Q = 23 m³/s; Fig. 1). It is famous for its considerable depth of 308 m, i.e., 224 m below current sea level (BAYLE & GRILLOT 1987). Wall karren are developing down to 170m below sea level. They testify to past epiphreatic conditions by successive flooding and draining. The Fontaine de Vaucluse appeared during the MSC (GILLI & AUDRA 2004). Seismic investigations reveal

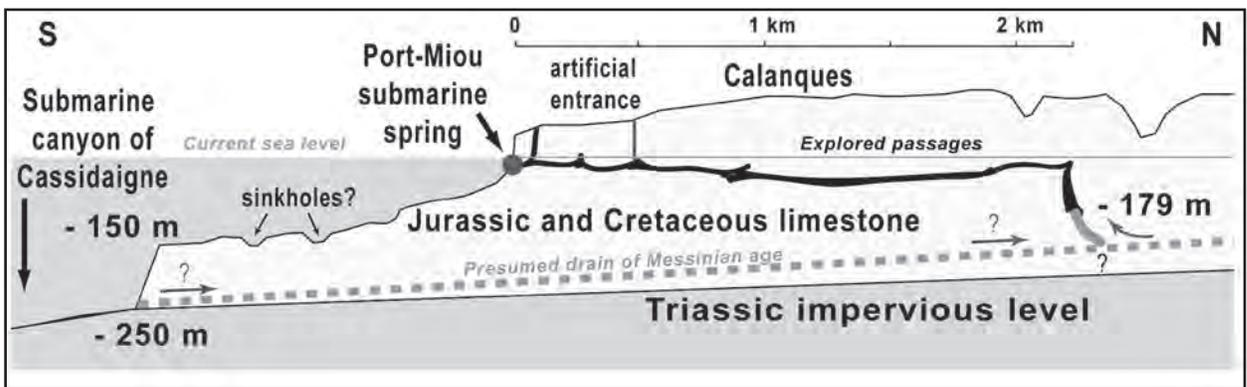


Figure 2: Port-Miou submarine spring. In the Messinian drain, opening offshore at the head of the Cassidaigne Canyon, the water is blocked by the density of the salt water. The underground flow follows a phreatic lift connected to the submarine spring (Blavoux et al. 2004; survey after Douchet & Fage 1993).

a Messinian canyon filled with sediments, located 20 km to the west and originating from the Fontaine de Vaucluse (SCHLUPP et al. 1997). This pocket valley has been filled during the Pliocene (Fig. 3). The fill blocked the canyon at depth and forced the flow upward and to use the past overflow route as a perennial spring. The lowest part of the karst is flooded to a great depth. A similar evolution occurred in Ardèche, where the Goul du Pont and Goul de la Tannerie springs have been explored by scuba divers down to -220 m (Fig. 1).

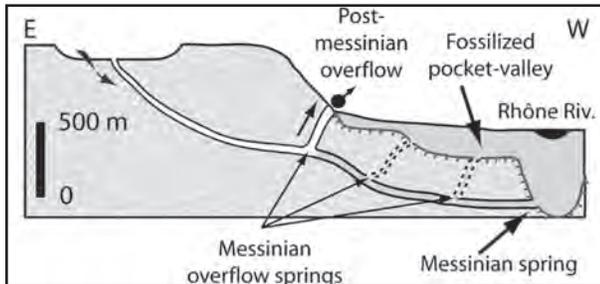


Figure 3: Speleogenetic model of the Vaucluse karst. The Messinian canyon of the Rhône River is filled with Pliocene deposits. Its bottom is at 900 m below current sea level. The Messinian cave system, which was probably connected to this canyon, has been flooded and filled with sediment during the Pliocene. Since that time, the underground flow has used a chimney-shaft opening to the current base level at the Fontaine de Vaucluse.

2.3 Drained karst: the Ardèche

The canyons were deeply entrenched during the Messinian and then filled with sediments during the Pliocene, causing a base-level rise of similar amplitude. This rise first occurred by flooding of the valleys during the Pliocene transgression, then by fluvial aggradation through to the end of the Pliocene (Fig. 4). Cave levels are correlated with the successive positions of the base level during the Messinian-Pliocene cycle.

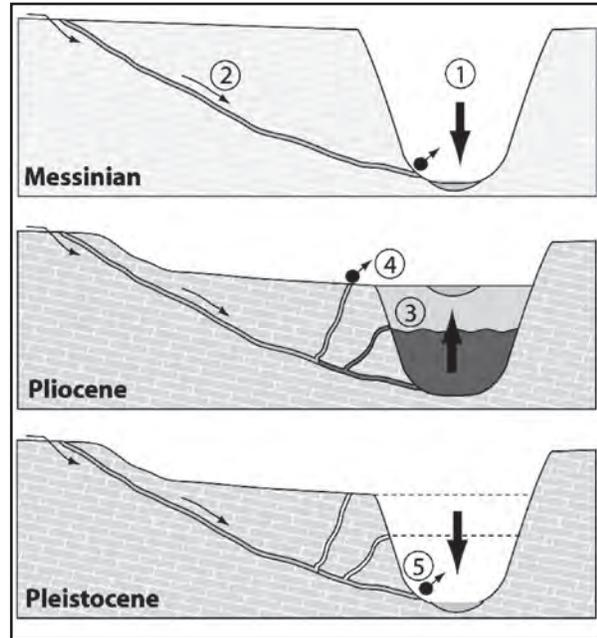


Figure 4: PAMS during the Messinian-Pliocene cycle. Left: Messinian canyon entrenchment caused the deepening of karst drainage. Center: Pliocene base level rise occurred in two steps – by marine ingressation as ria (dark gray), then by fluvial aggradation (light gray). Deep drainage uses phreatic lifts to emerge as vauclusian springs, recording successive positions of the base level. If the Messinian canyon is located below the current base level, it remains fossil; the karst remains flooded and discharges by a vauclusian spring (fontaine de Vaucluse type). Right: if the Messinian canyon is located above the current base level, the canyon is exhumed and the karst is drained. The current drainage uses the deep Messinian drain; the Pliocene phreatic lifts are abandoned as fossil “chimney-shafts”.

Foussoubie is a 25-km long cave system with a main drain displaying a regular gradient (2.5%) between the sinkhole and the resurgence in the Ardèche Gorge (Fig. 5). Above the resurgence are vertical series with phreatic features that



Figure 5: PAMS in the Foussoubie Cave System, Ardèche. The phreatic lifts resurge at vauclusian springs connected to the higher base-level positions corresponding to the Pliocene filling. During the Pleistocene, the Messinian canyon was exhumed and cleared of its Pliocene fill down to its bottom. Current drainage reuses the deep Messinian drain. The Pliocene phreatic lifts are abandoned as fossil “chimney-shafts” (Bigot 2002; Mocochain 2007; Mocochain et al. 2006, 2008).

clearly show a rising flow. The rectilinear long profile shows that the main drain developed during the Messinian, at a base level at the bottom of the Ardèche Canyon (BIGOT 2002; MOCOCHAIN 2007). Filling of the canyon causes the development of resurgences as phreatic lifts, or “chimney-shafts”. The elevations of resurgences record the stages of base-level rise due to Pliocene fluvial aggradation. During the Pleistocene, the Messinian canyon of the Ardèche was exhumed by clearing away of the Pliocene filling: Foussoubie chimney-shafts became fossil, and the Messinian drain returned to a vadose flow (Figs. 4, 5).

In partly exhumed canyons, the lower part of the karst has remained flooded since the beginning of the Pliocene, and they discharge as vauclusian springs (Fontaine de Vaucluse type). In the entirely exhumed canyons, the karst is drained and the chimney-shafts are fossil (Foussoubie type). In turn, the chimney-shafts, which are systematically associated with paragenesis, are interpreted as a **record of the PAMS**, which originates from a base-level rise. Consequently, a base-level rise is interpreted to be a founder speleogenetic event. Besides the Messinian-Pliocene cycle, other causes of base-level rise also produce *per ascensum* speleogenesis and the development of chimney-shafts.

3. Extrapolation of the PAMS to Other Causes of Base-Level Rise

The speleogenetic role of the Messinian-Pliocene cycle could be attributed to a dramatic base-level drop that allowed a deepening of karst drainage, followed by a base-level rise of similar magnitude. This base-level rise

flooded the deep drainage and developed chimney-shafts, sometimes associated with new horizontal cave levels, as in Saint-Marcel Cave, Ardèche (MOCOCHAIN et al. 2006). The occurrence of deep phreatic karsts, vauclusian springs, and chimney shafts all around the Mediterranean is a consequence of speleogenesis during the Messinian-Pliocene cycle (Figs. 1, 7).

Besides the Messino-Pliocene cycle, the PAMS applies to every kind of base-level rise (following a low base-level position). A base-level rise is shown by filling of the lowest parts of valleys by water, ice, or sediment. The driving force could be eustatic (transgression), tectonic (subsidence), climatic (clearing of slopes soils, glacial advance), or even anthropic (e.g., man-made dams).

3.1 The Miocene eustatic cycles

In the Rhodanian-Provence foreland basin between the Fontaine de Vaucluse and the Rhône, the marine molasse records several eustatic cycles during the Miocene (Aquitanian, Burdigalian). The regression, which is linked with tectonic uplift, follows valley entrenchment up to 100m-deep, with eventual flooding and filling with sediments by transgressions (BESSON et al. 2005a, 2005b; PARIZE et al. 1997). Near the Fontaine de Vaucluse, a fossil pocket-valley ends exactly at the Valescure Shaft, which displays characteristic chimney-shaft features. The Valescure Shaft used to be a vauclusian spring during the Burdigalian, following the filling of the pocket-valley with the molasse. An earlier outflow should exist, buried beneath the molasse sediments.

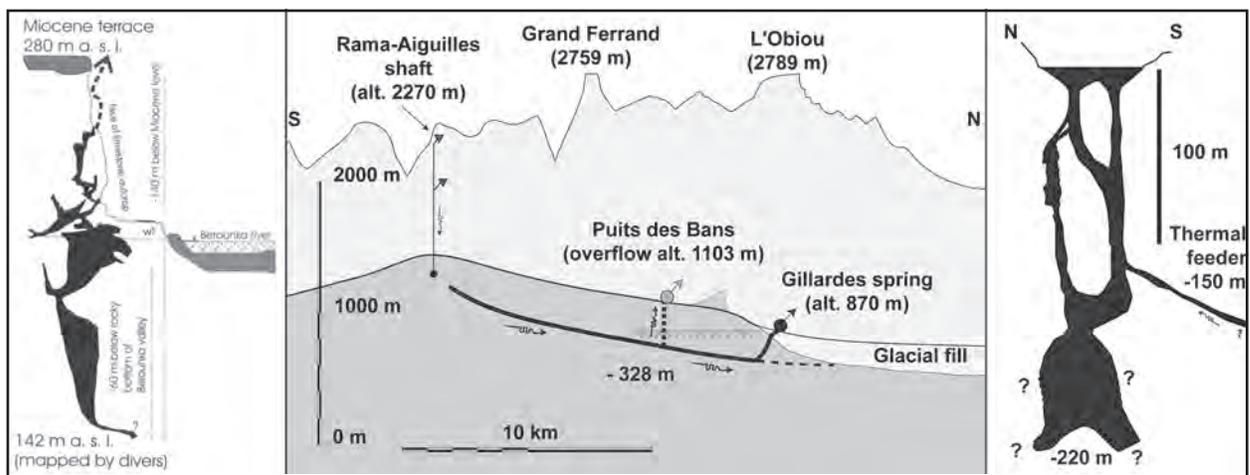


Figure 6: Left: Podtráťová jeskyně, Moravian karst, Czech Republic, a 140-m high chimney-shaft, the lowest part of which is flooded below the Beroukna valley (Bruthans & Zeman 2003). It could show a record of the base-level rise of the hydrologic network after pre-Badenian entrenchment. Center: the Puits des Bans and the Gillardes Spring (French Alps). The basin fill (glacial, lacustrine, and fluvio-glacial) has blocked the Gillardes Spring. In high water, the Puits des Bans, a 300m-high chimney-shaft, floods and overflows. Right: Lagoa Misteriosa (Brazil), a 200-m deep phreatic shaft, a window in a karst aquifer flooded after the continent subsidence (survey by G. Menezes).

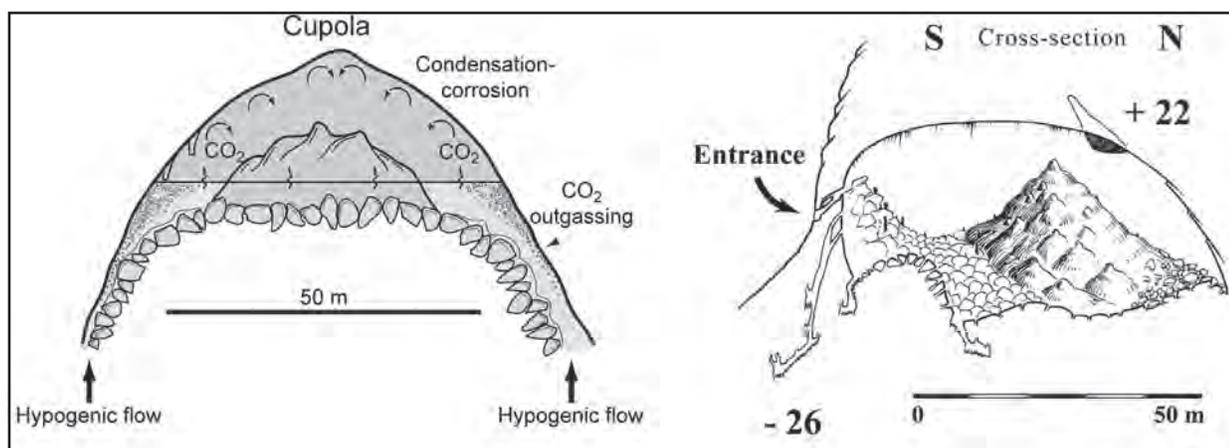


Figure 7: Distribution and origin of the deepest phreatic cave systems in the world.

In the Rhodanian-Provence basin, the speleogenetic influence of the Miocene eustatic cycles is partly hidden by the imprint of the younger Messinian-Pliocene eustatic cycle. On the contrary, the Paratethys molassic basin of central Europe, at least in its northern part (Czech Republic, Slovakia, Poland, etc.), has not been affected by Messinian entrenchment. Consequently, the oldest eustatic cycles are better recorded. The transgressions of the Carpathian (i.e., Burdigalian) and especially of the Middle-Badenian (i.e., Langhian-Serravalian) follow continental erosional phases, which deepened valleys as much as 150-200 m, and which were later fossilized. Pre-Badenian karsts are well-known: tower karst in Zbrasov (Czech Republic) partly exhumed from the molasse; caves filled with molasse in Bohemian; caves and fluviokarst morphologies in the Moravian karst (KADLEK et al., 2001). In the Bohemian karst, the Podtráťová jeskyně (cave) is a chimney-shaft partly drained and more than 100 m deep (Fig. 6). It is developed below the Beroukna Valley, which was entrenched before the Burdigalian and then exhumed during the Pleistocene (BRUTHANS & ZEMAN 2003, Fig. 6). If some caves in this area have a hypogenic origin, its chimney-shaft features would have recorded the Miocene base-level rise by *per ascensum* speleogenesis.

3.2 Glacio-eustatic transgression

Post-glacial sea-level rises have flooded the coastal karsts (Fig. 7), including the cave systems developed during previous low sea levels. It is evidenced by submerged speleothems, which have been observed down to -120m, around the Gulf of Mexico: Yucatan Peninsula, Bahamian blue holes, Wakula Spring in Florida, etc. Such types of karst discharge through vauculian springs at the mouths of phreatic lifts. In French Normandy, Pleistocene sea-level changes are well recorded in cave systems developed in chalk. The high conductivity of the chalk allows cave

systems to adapt precisely to the slightest base-level changes, with chimney-shafts less than 10 m high (RODET 1991; RODET et al. 2001).

3.3 Fluvio-glacial flooding

Glacial retreat leaves moraine dams across valleys. Behind them, lacustrine and fluvio-glacial sedimentation occurs, sometimes up to several hundred meters high. Cave outlets connected to the valley bottom become plugged. Some chimney-shafts are still developing, allowing phreatic lifts from deep passages up to the uplifted base level. The height of the chimney-shafts corresponds to the height of the base level rise. The Puits des Bans (French Alps), is a 300-m high chimney-shaft (Fig. 6).

3.4 Base-level rise after continental subsidence

In Brazil, the Lagoa Misteriosa is a deep-phreatic shaft explored to -220 m by scuba divers (Fig. 6). Regional subsidence (communication from A. AULER) can be considered a relative base-level rise that has flooded the karst.

4. Conclusion

Studies of the Messinian-Pliocene eustatic cycle in the Mediterranean allow us to design a model of karst adaptation to major oscillations of base level. Pliocene base-level rise has flooded the karst and systematically produced phreatic lifts – chimney shafts – which feed vauculian springs. Some cave systems remain flooded, and others have been partly or entirely drained after Pleistocene re-entrenchment of the valleys. Other causes of base-level rise (eustacy, fluvial aggradation, continental subsidence), less significant in amplitude, have the same effect on PAMS. Consequently, there should be a global genetic model for most deep-phreatic systems (Fig. 7). Some of them have a hypogenic origin (e.g., in South Africa, North America, etc.)

(Audra 2007). However, most of them could correspond to a base-level rise inducing the PAMS, which first flooded the karst and then allowed the development of phreatic lifts, chimney-shafts, and of vauclusian springs,

References

- AUDRA P. (1997) Les réseaux noyés profonds français et leur origine. 7^e Rencontre d'octobre, 27-31
- ANTHONY D.M. and Granger D.E. (2004) A Late Tertiary origin for multilevel caves along the western escarpment of the Cumberland Plateau, Tennessee and Kentucky, established by cosmogenic ²⁶Al and ¹⁰Be. *Journal of Cave and Karst Studies*, **66:2**, 46-55
- AUDRA P. (2007) Karst et spéléogénèse épigènes, hypogènes, recherches appliquées et valorisation. Habilitation à diriger des recherches, Université de Nice Sophia-Antipolis. 278 p.
- BAYLE B. and GRAILLOT D. (1987) Compte-rendu hydrogéologique de l'opération Spéléonaute du 2/8/85, Fontaine de Vaucluse. *Karstologia*, **9**, 1-6.
- BESSON D., PARIZE O., RUBINO J.-L., AGUILAR J.-P., AUBRY M.-P., BEAUDOIN B., BERGGREN W. A., CLAUZON G., CRUMEYROLLE PH., DEXCOTÉ Y., FIET N., IACCARINO J., JIMÉNEZ-MORENO G., LAPORTE GALAA C., MICHAUX J., SALIS K. VON, SUC J.-P., REYNAUD J.-Y., and WERNLI R. (2005A) Un réseau fluvial d'âge Burdigalien terminal dans le Sud-Est de la France : remplissage, extension, âge, implications. *C. R. Geoscience*, **337**, 1045-1054.
- BESSON D., BORGOVINI R., CONESA G., CORNÉE J.J., DEMORY FR., DEXCOTÉ Y., DUVAIL C., GALLONI FR., LE STRAT P., MÜNCH PH., OUDET J., PARIZE O., REYNAUD J.Y., and RUBINO J.L. (2005B) Les systèmes oligo-miocènes carbonatés et clastiques de Basse-Provence. Des témoins de l'évolution géodynamiques de la marge provençale et du bassin d'avant-pays alpin. Livret-guide d'excursion commune ASF – GDR « Marges Golfe du Lion ».
- BIGOT J.-Y. (2002) Conduits ascendants dans les gorges de l'Ardèche : les avens Cordier, Rochas et de Noël. 12^e Rencontre d'octobre, 15-19
- BLANC J.-J. and MONTEAU R. (1988) Le karst du massif des Calanques (Marseille-Cassis). *Karstologia*, **11-12**, 17-24.
- BLAVOUX B., GILLI E. and ROUSSET C. (2004) Alimentation et origine de la salinité de l'émergence karstique sous-marine de Port Miou, Marseille - Cassis – Bouches-du-Rhône. *C.R. Geosciences*, **336**, 523-533.
- BRUTHANS J. and ZEMAN O. (2003) Factors controlling exokarst morphology and sediment transport through caves: comparison of carbonate and salt karst. *Acta carsologica*, **32:1**, 83-99
- CAMUS H. (2003) Vallées et réseaux karstiques de la bordure carbonatée sud-cévenole. Relations avec la surrection, le volcanisme et les paléoclimats. Thèse, Bordeaux. 675 p.
- Cavalera T. (2007) Étude du fonctionnement et du bassin d'alimentation de la source sous-marine de Port-Miou (Cassis, Bouches-du-Rhône). Approche multicritères. Thèse, Marseille. 403 p.
- CLAUZON G., PUIG J.-M. and GUENDON J.-L. (1997) Manifestations karstiques induites par le creusement messinien: exemples rhodano-duranciens. Réunion « Géomorphologie quantitative et paléogéographie dans le domaine karstique méditerranéen », La Sainte-Baume, Livret-guide, 33 p.
- COLLINA-GIRARD J. (1996) Préhistoire et karst littoral : la grotte Cosquer et les Calanques Marseillaises, Bouches-du-Rhône, France. *Karstologia*, **27**, 27-40
- COUTURAUD A. (1992) Les cavités du Comtat venaissin (Vaucluse). *Spelunca*, **45**, 25-32
- DOUCHET M. and FAGE L.-H. (1993) En plongée sous les Calanques. Port Miou et le Bestouan. *Spéléo*, **12**, 3-6.
- FORD D. C. (1977) Genetic classification of solutional cave systems. 7th International Congress of Speleology, 189-192
- GILLI É. (2001) Compilation d'anciennes mesures de débit à Port Miou. Apport à l'hydrogéologie de la Provence. 7^e Colloque d'hydrogéologie en pays calcaire et milieu fissuré, 157-160.
- GILLI É. and AUDRA P. (2004) Les lithophages pliocènes de la fontaine de Vaucluse (Vaucluse, France). Un argument pour une phase messinienne dans la

- genèse du plus grand karst noyé de France. C. R. Geosciences, **336:16**, 1481-1489.
- GRANGER D. E., FABEL D. and PALMER A. N. (2001) Plio-Pleistocene incision of the Green River, Kentucky, from radioactive decay of cosmogenic ^{26}Al and ^{10}Be in Mammoth Cave sediments. GSA Bulletin, **113:7**, 825-836
- HÄUSELMANN P., GRANGER D. E., JEANNIN P.-Y. and Lauritzen S. E. (2007) Abrupt glacial valley incision at 0.8 Ma dated from cave deposits in Switzerland. Geology, **35:2**, 143-146
- KADLEK J., HERCMAN H., BENES V., SROUBEK P., DIEHL J. F. and GRANGER D. (2001) Cenozoic history of the Moravian karst (northern segment): cave sediments and karst morphology. Acta Mus. Moraviae, Sci. geol., **LXXXVI**, 11-160.
- MOCOCHAIN L. (2007) Les manifestations géodynamiques –externes et internes- de la crise de salinité messinienne sur une plate-forme carbonatée périméditerranéenne : le karst de la Basse-Ardèche (Moyenne vallée du Rhône ; France). Thèse, Aix-en-Provence. 221 p.
- MOCOCHAIN L., CLAUZON G., BIGOT J.-Y. and BRUNET P. (2006) Geodynamic evolution of the perimediterranean karst during the Messinian and the Pliocene: evidence from the Ardèche and the Rhône Valley systems canyons, Southern France. Sedimentary Geology, **188-189**, 219-233.
- MOCOCHAIN L., AUDRA P., BIGOT J.-Y., CLAUZON G., BELLIER E., PARIZE O. and MONTEIL P. (2008) The Messinian Salinity Crisis manifestations on landscape geodynamic (karst surface, river piracy, and cave levels: Example of the Lower Ardèche River (Rhône Mid-Valley). Geomorphology [in press]
- PALMER A. N. (1987) Cave levels and their interpretation. The NSS Bulletin, **49**, 50-66
- PARIZE O., RUBINO J.-L. and JAVAUX C. (1997) Architecture et géométrie des corps tidaux bioclastiques comblant les paléovallées miocènes au sud-est du bassin de Carpentras. Publ. ASF, **27**, 215-216.
- RODET J. (1991) La craie et ses karsts. Thèse d'État, Paris IV. 560 p.
- RODET J., MASSEI N., LAIGNEL B. and DUPONT J.-P. (2004) The karstic delta as a morphological consequence of base level variations. Example of a chalk karst system in the Western Paris Basin (Normandy, France). Journées européennes de l'AFK - Le karst de la craie en Normandie, 64-65.
- SCHLUPP A., CLAUZON G. and AVOUAC J.-P. (2001) Mouvements post-messiniens sur la faille de Nîmes : implications pour la sismo-tectonique de la Provence. Bulletin de la Société Géologique de France, **172 : 6**, 697-711.